

REPUBLIC OF TURKEY



Climate and Threats on Cultural Heritage Erasmus+ KA229 Project

First short-term pupils exchange activity 07-13 November 2021

Kütahya, Turkey





LOCATION

Turkey is a country which is located on two continents; Asia and Europe.

Turkey is bordered by eight countries: Greece ,Bulgaria ,Georgia , Armenia, Nakhichevan, Iran, Iraq and Syria.



BASIC INFORMATION

- Capital city: Ankara
- Largest City: Istanbul
- Official Language : Turkish
- Declaration of Republic:29 October 1923
- Population: 83 Million



ATATÜRK

Atatürk is the founder and first Republic President of Turkey. Known as the father of Turks. He introduced many radical reforms to modernize and develop the country. Some of them are;

- Democracy
- Civil and politics right to the women
- Passing to the Latin alphabet



EDUCATION


Compulsory education is twelve years.

- -Pre-school education ages 4-6 years old.
- -Primary School 6-10 years old.
- -Lower-secondary school 11-14 years old.
- -Secondary School 14-18 years old.



According to constitution of Turkey all the educational activities are free of charge for the citizens. The Ministry of National Education is responsible managing all educational institues. YÖK (High Education Council) manage the universities.

POPULER DESTINATIONS



ISTANBUL


Istanbul is the biggest city of Turkey. During the history Istanbul was the capital city of Ottoman and Roman Empire.

The population is 15 million.











Galata Tower


Ortaköy Mosque Topkapı Palace



Maiden Tower



Hagia Sophia Mosque



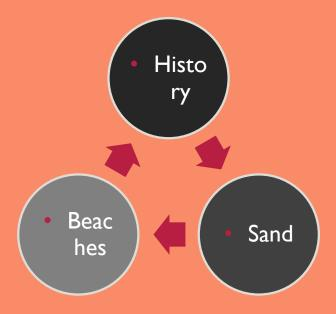
Boshporus

Every year eighteen million tourists visit Istanbul to see monument and architectural masterpieces of two Empires. Also they can see Asia and Europe from Bosphorus at the same time.



Every year twenty millions tourists visit Antalya to see history, beaches and sand which gold color.

ANTALYA





CAPPADOCIA

In Cappadocia there are many Earth Pyramid. These pyramids consisted as a result of volcanic eruption of Erciyes Mountain. Rain, snow and wind shaped them during the history.

Geographer Strabo, wrote to his book on the borders of this area.









Climate and Threats on Cultural Heritage Erasmus+ KA229 Project

First short-term pupils exchange activity 07-13 November 2021

Kütahya, Turkey

THANK YOU VERY MUCH